Taipan Wall (Gunigalg area)

Rock Climbing Information



Background

There have been changes to rock climbing in Grampians (Gariwerd) National Park as part of a review of activities in the park, including extensive assessments to understand cultural and environmental values. Following assessments with the Gariwerd Traditional Owners, more than 100 rock climbing areas and 13 bouldering sites were identified. Rock climbing can only occur in these designated areas.

Taipan Wall (Gunigalg area)

Aboriginal cultural heritage has been identified at Taipan Wall in the Grampians (Gariwerd) National Park. This cultural heritage is important to the Gariwerd Traditional Owners represented by Barengi Gadjin Land Council Aboriginal Corporation, Eastern Maar Aboriginal Corporation and Gunditj Mirring Traditional Owner Aboriginal Corporation, who have lived in Gariwerd for thousands of years.

Parks Victoria and the Gariwerd Traditional Owners have taken steps to protect this cultural heritage which has resulted in changes to site access and rock climbing routes at Taipan Wall. Access is conditional on climbers adhering to the new restrictions

Access to climbing areas

Access is available from Camp Sandy, Mt Zero Picnic Area and Stapylton Campground. All these access points converge on to the Mt Stapylton walking track. To access Taipan Wall, proceed on the Mt Staplyton (Gunigalg) walking track to Trackside Boulders where a rock climber's access bollard is located, continue uphill following steps, until arrival at the rock climbing area within 12m of the cliff base. At this location there is signage outlining information on rock climbing access.

Where is rock climbing permitted?

Signage has been installed which indicates areas where rock climbing is permitted and not permitted at Taipan Wall. It is the responsibility of rock climbers to know where they can and cannot rock climb.

Rock climbing is permitted at Grey and Green Walls. Access to this area and the adjoining Atomic Tadpole area is via Central Buttress only.

Access is prohibited between the Atomic Tadpole area and Taipan Wall.

Do not access Grey and Green Walls area from Taipan Wall 'Designated Climbing Area' or vice versa.

Rock climbing is permitted from *Gunigalg Gully Connection* to *Sordid Orchids* and access to these areas is via Central Buttress only. **Do not access these areas from Taipan Wall 'Designated Climbing Area' or vice versa.**

Rock climbing is not permitted at Spurt Wall. The area south of Taipan Wall, known as Spurt Wall is closed and is outside the designated climbing area. This area requires further cultural and environmental assessments. This includes the climbs south of *Naja* and Spurt Wall and extends to Afterglow. Signage on site will clearly define the boundary between the designated and nondesignated climbing areas. **Do not access Taipan Wall via afterglow or Spurt Wall areas**.

Traditional Owners have supported a nuanced approach to protecting cultural heritage values at Taipan Wall. Climbers must treat the exclusion areas with the utmost respect. Climbing in this area is a privilege, not a right.

What climbs are open/closed at Taipan Wall (Gunigalg area)?

Name of climb	Status	Detail
Gunigalg Gully Connection	Open	Access from Grey and Green Walls
Mission over Tokyo	Open	Access from Grey and Green Walls
Atomic tadpole	Open	Access from Grey and Green Walls
Posy	Open	Access from Grey and Green Walls
Tokyo Rose	Open	Access from Grey and Green Walls
Tokyo connection	Open	Access from Grey and Green Walls
Ukrainian geranium	Open	Access from Grey and Green Walls
Sordid orchids direct	Open	Access from Grey and Green Walls
Sordid orchids	Open	Access from Grey and Green Walls
Black adder	Open	Access from Grey and Green Walls
Project (open) "Hanging Groove"	Open	Access from Grey and Green Walls
Dinosaurs don't dyno	Closed	Route decommissioned due to proximity to cultural heritage
Dinosaurs don't Dyno (LHF)	Closed	Route decommissioned due to proximity to cultural heritage
Lure Groove	Rerouted	To rock climb <i>Lure Groove, Clean Sweep, Dance of Life</i> and <i>Clean Sweep Connection</i> you need to carry a slick clip to allow access to these climbs. Start as per the <i>Great Divide</i> , head left at third horizontal and continue up the small, left hand, diagonal crack to the fourth horizontal (avoid the unstable flake). Continue left and up vertical crack to the roof. Head left at the roof as far as the flake. Place cams in the roof horizontal and reach up to stick clip the bolt. Continue as per the original guidebook description.
Clean Sweep	Rerouted	
Dance of Life	Rerouted	
Clean Sweep Connection	Rerouted	
The Mint	Rerouted	The Mint now begins from the start of The Great Divide and follows the initial route description for Lure Groove/ Clean Sweep and Clean Sweep Connection/ Dance of Life (listed above). Follow this to the roof. Traverse right under the roof. Continue as per the original guidebook description.
The Great Divide	Open	The start of <i>The Great Divide</i> is also the start of <i>Lure Groove, Clean Sweep, Dance of Life, Clean Sweep Connection,</i> and <i>The Mint</i> .
Divided Years	Open	Approach only by rappel from above and exit by climbing or jumaring out.
The Chick is Trouble	Open	<i>The Chick is Trouble</i> begins to the left of a tree growing off a small ledge that is denoted with a sign.
Daedalus	Rerouted	Start as per The Chick is Trouble. Traverse right at the second deep
The Seventh Banana	Rerouted	horizontal ledge. Continue as per guidebook description
Chinook	Open	
Sirocco	Open	
Father oblivion	Open	
Pythonesque	Open	
Project (closed)	Open	
Cardigan street	Open	

Parks

Name of climb	Status	Detail
Mirage	Open	
Arabic Mint	Open	
Orange Desire	Open	
Snake in the Grass	Open	
Hydra	Open	
Medusa	Open	
The Seventh Pillar Left Variant	Open	
The Seventh Pillar Free Variant	Open	
Seventh Pillar Direct Finish	Open	
The Seventh Pillar	Open	
The Seventh Pillar Right Variant	Open	
Slytherin	Closed	Route decommissioned due to proximity to cultural heritage
Project (closed)	Open	
Quetzalcoatl	Open	
Feather boa	Open	
Kundalini	Open	
Askleipos	Open	
Lawrence of Arabia	Open	Do not lower into area around <i>Serpentine Direct start</i> . This only includes a small section of the traverse between <i>Feather</i> Boa and <i>Serpentine</i> .
Scud Buster	Descent Rerouted	Do not lower into area around <i>Serpentine Direct start</i> . This only includes a small section of the traverse between <i>Feather</i> Boa and <i>Serpentine</i> .
Serpentine direct start	Closed	Route decommissioned due to proximity to cultural heritage
Angst left Hand Start (Project) Angst Rage	Descent Rerouted	Abseil Station at Serpentine first pitch ledge moved north
Serpentine	Descent Rerouted	Abseil Station moved north to protect cultural heritage.
Sidewinder	Descent Rerouted	Abseil Station on the ledge of the first pitch of <i>Serpentine</i> moved north to protect cultural heritage.
Sneaky snake	Open	Can only be accessed from <i>Naja</i> .
Naja	Open	
Nether	Closed	
Groovy	Closed	
Groove Train	Closed	
Snakes on a Train	Closed	All climbs south of Naja are closed
Snake Flake	Closed	
Le Serpent de' Pantalon	Closed	



Name of climb	Status	Detail
Snake Flake Southern delight linkup (Project)	Closed	
The invisible Fist	Closed	
Southern Delight	Closed	
Fisting Party	Closed	All climbs south of Naja are closed
Jumping viper	Closed	
World Party	Closed	
The World Party into Anaconda	Closed	
Constrictor	Closed	
Anaconda	Closed	
Forked Tongue	Closed	
Mt T	Closed	
Mr Joshua	Closed	
Sheek Naja Ket	Closed	
Project (formally known as the Old Dog)	Closed	
Tourniquet	Closed	
Venom	Closed	
Rattler	Closed	
Rattlesnake Shake	Closed	
Каа	Closed	
Spurt Wall <i>(all routes)</i>	Closed	The area south of Taipan Wall known as Spurt Wall is closed and is outside the Designated Climbing area. This area requires further cultural and environmental assessments. Rock climbing is not permitted in this area until further advice. This includes the climbs south of <i>Naja</i> and Spurt Wall and extending to Afterglow.
Afterglow Wall (all routes)	Open	Access is only permitted from the south/ Between the Sheeps area. Access is not permitted from Taipan Wall/ Spurt Wall areas.

Further information:

Please see the next page for images showing changes to climbs and exclusion areas. For more detailed information regarding rock climbing in Gariwerd please refer to the Gariwerd Rock Climbing FAQs document found <u>here</u> and for regular updates please visit <u>parks.vic.gov.au</u>




Dance of Life

New route is highlighted in green Closed route is highlighted in purple




Daedalus and Seventh Banana

New route is highlighted in green

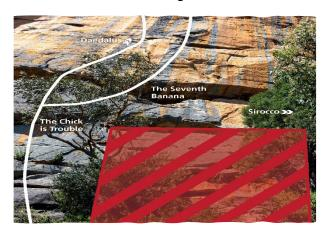


The Great Divide, Dance of life and the Mint

New routes are highlighted in green (Source: The Crag)

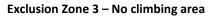


Exclusion Zone 1 – No climbing area



Exclusion Zone 2 – No climbing area





AN



